### Place & Economy Services

### Finance Monitoring Report – Final 2019-20

## 1. <u>SUMMARY</u>

#### 1.1 Finance

Previous Status	Category	Target	Current Status	Section Ref.
Green	Income and Expenditure	Balanced year end position	Green	2
Green	Capital Programme	Remain within overall resources	Green	3

### 2. INCOME AND EXPENDITURE

### 2.1 Overall Position

Forecast Variance - Outturn (Previous Month) £000	Directorate	Budget 2019/20 £000	Actual £000	Variance (March) £000	Variance (March) %
+23	Executive Director	2,046	2,068	+23	1
-414	Highways	19,653	19,231	-422	-2
-65	Passenger Transport	7,081	7,134	+52	1
	Environmental & Commercial				
-2,184	Services	38,240	35,988	-2,251	-6
-759	Infrastructure & Growth	2,044	1,115	-929	-46
0	External Grants	-15,293	-15,293	0	0
-3,400	Total	53,771	50,243	-3,528	-7

The service level budgetary control report for the end of the Financial year 2019-2020 can be found in <u>appendix 1</u>.

Further analysis of the results can be found in <u>appendix 2</u>.

### 2.2 Significant Issues

#### <u>Winter</u>

The costs for delivering the winter service had increased predominantly due to the change in type of highway service contract that is now in place. Under the old contract, which was tendered back in 2005, winter maintenance was paid for under a

schedule of rates which increased by inflation each year. Under the new contract (tendered in 2016) winter is paid for on an actual cost basis. Under the new contract, individual rates for drivers and salt in particular, have increased as have fixed costs such as vehicle hire. Overheads on the Skanska contract are also now attributed to individual budget lines which was not the case in the past. This means that it is clearer what the cost of delivering the service is and allows for far more informed budget planning.

Unfortunately the increased cost for delivering winter services was not picked up earlier because the first winter (17/18) under the new contract was exceptionally harsh and the high number of gritting runs masked the fact that the actual cost of delivering the service had increased. The mild winter In 18/19 resulted in a very low number of gritting runs and although over spent the overspend was relatively small and was attributed to one-off costs rather than a fundamental increase in the actual service cost.

The original overspend for 19/20 was £463k which estimated 53 runs. This was reviewed in January and the number of runs estimated lowered to 46 runs given the milder than average winter, reducing the forecasted overspend to £259k. Due to warmer weather conditions during March the total number of full runs completed for 19/20 was 33, subsequently reducing the actual overspend to £74k.

### Waste Private Finance Initiative (PFI) Contract

Due to breakdowns at the Mechanical Biological Treatment (MBT) facility and damage caused by storm Ciara, less waste was processed through the MBT in 2019/20 which resulted in a significant reduction in our landfill tax spend. In addition, we resolved a dispute in our favour over waste from the composting hall that was landfilled in April. The level of plant performance and additional MBT breakdowns combined with less residual waste being delivered for treatment, led to a £2,500,000 underspend for landfill tax last year.

The budget was based on a set of contract savings being agreed with our PFI contractor and implemented by 1st April 2019, unfortunately, these contract changes were delayed. Whilst this created a budgetary pressure, it was more than offset by a reduction in contract waste collected combined with a (one-off) contract penalty for a lack of reduction in the biodegradability of waste landfilled during the 2018/19 financial year. This resulted in a further saving of £260,000.

Following agreement at the Highways and Infrastructure committee to implement a van and trailer e-permit scheme at the Household Recycling Centres (HRCs), there were additional one-off costs of approximately £100,000.

The above elements plus other savings within Waste combined to form an underspend of £2,585,000.

## 3. BALANCE SHEET

## 3.1 Reserves

A schedule of the Service's reserves can be found in appendix 5.

## 3.2 Capital Expenditure and Funding

### Expenditure

No significant issues to report.

## Funding

A further grant have been awarded from the Department for Transport since the published business plan, this being Pothole grant funding 19/20 (£0.802m).

A new grant has been awarded in 19/20 (£0.680m) via Highways England through the Department for Transports (DfT) Designated Funds Programme providing a contribution to the feasibility, design and delivery of the Northstowe Heritage Facility.

Wisbech Access Strategy - £6m funding has been paid by the Combined Authority towards this scheme, although expenditure is expected to take place in 2020-21.

All other schemes are funded as presented in the 2019/20 Business Plan.

A detailed explanation of the position can be found in <u>appendix 6</u>.

# APPENDIX 1 – Service Level Budgetary Control Report

Outturn Variance (February)			Budget 2019/20	Actual Close 2019/20	Variance	9
£000's 👻	*	V	£000's 👻	£000's 👻	£000's 🖵	%
E	xecutive Director					
23	Executive Director		2,046	2,068	23	10
23	Executive Director Total		2,046	2,068	23	1
н	lighways					
1	Asst Dir - Highways		157	159	2	1'
722	Local Infrastructure Maintenance and Improvement		6,085	7,085	1,000	16
-252	Traffic Management		-95	-412	-318	-336
-135	Road Safety		528	418	-110	-21
-126	Street Lighting		10,086	9,942	-144	-1
-48	Highways Asset Management		407	344	-63	-15
-835	Parking Enforcement		0	-869	-869	0
259	Winter Maintenance		2,141	2,215	74	3
-0	Bus Operations including Park & Ride		343	349	5	1
-414	Highways Total		19,653	19,231	-422	-2
	assenger Transport		0 700	0.740	47	0
-212	Community Transport		2,789	2,742	-47	-2
147 -65	Concessionary Fares Passenger Transport Total		4,292 <b>7,081</b>	4,391 <b>7,134</b>	99 <b>52</b>	2
7 242	invironmental & Commercial Services Asst Dir - Environment & Commercial Services County Planning, Minerals & Waste		-25 449	-16 716	9 267	35 59
62	Historic Environment		80	131	51	64
-0	Flood Risk Management		419	427	9	2
-2	Energy Projects Director		28	31	3	10
-1	Energy Programme Manager		58	54	-5	-8
-2,492	Waste Management		37,231	34,646	-2,585	-7
-2,184	Environmental & Commercial Services Total		38,240	35,988	-2,251	-6
	nfrastructure & Growth					
0	Asst Dir - Infrastrucuture & Growth		160	162	3	2
0	Major Infrastructure Delivery		1,300	1,215	-85	-7
29	Transport Strategy and Policy		33	29	-05	-13
-23	Growth & Development		551	531	-4 -20	-4
-764	Highways Development Management		0	-822	-822	0
-759	Infrastructure & Growth Total		2,044	1,115	-929	-4
-3,400 T	otal		69,065	65,537	-3,528	÷
-						
<b>G</b> 0	Frant Funding Non Baselined Grants		-15,293	-15,294	-0	0
0	Grant Funding Total		-15,293	-15,294	-0	(
-3,400 0	Overall Total		53,771	50,243	-3,528	-7
3,400 0			55,771	50,245	5,520	-1

## **APPENDIX 2 – Commentary on Outturn Position**

Number of budgets measured at service level that have an adverse/positive variance greater than 2% of annual budget or £100,000 whichever is greater.

Service	Current Budget for 2018/19	Actual	Vari	ance	
	£'000	£'000	£'000	%	
Local Infrastructure Maintenance and Improvement	6,085	7,085	+1,000	+16	
The Highways shared service with Peterborough City Council was originally budgeted to be implemented in 2019/20 but this will not be achieved until 2020/21. The saving was included in this budget line and so created an overspend of £150k. There is an additional overspend of £650k for the use of Rhino for crack sealing circa 100 sites and £45k for the hire of additional patcher, which were not originally budgeted for. These overspends have been covered by underspends elsewhere within the Highways Directorate.					
Traffic Management	-95	-412	-318	-336	
More income from road closures a budgeted.	More income from road closures and opening permits was received than was originally budgeted.				
Road Safety	528	418	-110	-21	
The underspend is from of a mixtu business planning saving made a				ncome and a	
Street Lighting	10,086	9,942	-144	-1	
A refund was received for over payment of energy costs from a previous supplier.					
Parking Enforcement	Parking Enforcement0-869-8690				
Bus lane enforcement provided additional income in excess of the budget set. New cameras have been installed during the year and so the level of income is difficult to predict.					
Winter Maintenance	2,141	2,215	+74	+3	
The costs for delivering the winter service had increased predominantly due to the change in type of highway service contract that is now in place. Under the old contract, which was tendered back in 2005, winter maintenance was paid for under a schedule of rates which increased by inflation each year. Under the new contract (tendered in 2016) winter is paid for on an actual cost basis. Under the new contract, individual rates for drivers and salt in particular, have increased as have fixed costs such as vehicle hire. Overheads on the Skanska contract are also now attributed to individual budget lines which was not the case in					

the past. This means that it is clearer what the cost of delivering the service is and allows for far more informed budget planning.

Unfortunately the increased cost for delivering winter services was not picked up earlier because the first winter (17/18) under the new contract was exceptionally harsh and the high number of gritting runs masked the fact that the actual cost of delivering the service had increased. The mild winter In 18/19 resulted in a very low number of gritting runs and although over spent the overspend was relatively small and was attributed to one-off costs rather than a fundamental increase in the actual service cost.

The original overspend for 19/20 was £463k which estimated 53 runs. This was reviewed in January and the number of runs estimated lowered to 46 runs given the milder than average winter, reducing the forecasted overspend to £259k. Due to warmer weather conditions during March the total number of full runs completed for 19/20 was 33, subsequently reducing the actual overspend to £74k.

Community Transport	2,789	2,742	-47	-2
---------------------	-------	-------	-----	----

This service is provided on behalf of the Combined Authority. On 7th February 19 the E&E Committee agreed to fund the replacement bus services until the end of March 2020. Costs in this area came in lower than expected partly due to some of the contracts not being let due to a lack of bidders and also some of contracts tendered were less than expected.

Concessionary Fares	4,292	4,391	+99	+2
---------------------	-------	-------	-----	----

This service is being provided on behalf of the Combined Authority and was initially forecasting an underspend due to the change in eligibility being linked to the increased pensionable age and the reduction in the number of bus routes. There was an increase in spend due to increased usage of the Busway and services from the Park & Ride sites leading to an overspend against the revised budget. This, however, balanced against the reduction in spend on Community Transport.

Owing to the planning committee decision that went against the officer recommendation on the Waterbeach Energy for Waste proposal last September, the Public Inquiry has now been held and the costs of this appeal are now known. To cover the legal expenditure and specialist officer advice (excluding the CCC employed officer time) amounts to £223k. The County Planning, Mineral and Waste Team budget does not include the cost of any planning appeals.

|--|

The Historic Environment team generates the majority of its operating costs from a variety of income sources. Some posts in the team are more focused to income generation than others, and two of these have fallen vacant, leading to a shortfall in the level of income generated.

Waste Management         37,231         34,646         -2,585         -7
--

Due to breakdowns at the Mechanical Biological Treatment (MBT) facility and damage caused by storm Ciara, less waste was processed through the MBT in 2019/20 which resulted in a significant reduction in our landfill tax spend. In addition, we resolved a dispute in our favour

over waste from the composting hall that was landfilled in April. The level of plant performance and additional MBT breakdowns combined with less residual waste being delivered for treatment, led to a £2,500,000 underspend for landfill tax last year.

The budget was based on a set of contract savings being agreed with our PFI contractor and implemented by 1st April 2019, unfortunately, these contract changes were delayed. Whilst this created a budgetary pressure, it was more than offset by a reduction in contract waste collected combined with a (one-off) contract penalty for a lack of reduction in the biodegradability of waste landfilled during the 2018/19 financial year. This resulted in a further saving of £260,000.

Following agreement at the Highways and Infrastructure committee to implement a van and trailer e-permit scheme at the Household Recycling Centres (HRCs), there were additional one-off costs of approximately £100,000.

The above elements plus other savings within Waste combined to form an underspend of  $\pounds 2,585,000$ .

Major Infrastructure Delivery	1,300	1,215	-85	-7%		
Funding was allocated to pay for work related to the Guided Busway defects and legal work based on previous year's expenditure. The amount spent in 2019/2020 was slightly less than previous years.						
Highways Development0-822-8220Management0-8220						
Section 106 and section 38 fees came in higher than budgeted for new developments which have led to an overachievement of income.						

# APPENDIX 3 – Grant Income Analysis

The table below outlines the additional grant income, which is not built into base budgets.

Grant	Awarding Body	Expected Amount £'000
Grants as per Business Plan	Various	15,293
Non-material grants (+/- £30k)		0
Total Grants 2019/20		15,293

# APPENDIX 4 – Virements and Budget Reconciliation

	£'000	Notes
Budget as per Business Plan	52,783	
Transfer of Trading Standards service to P&C	-694	
Transfer of budget for Insurance Recharges to match funding from LGSS Managed	1,692	
Non-material virements (+/- £30k)	-10	
Current Budget 2019/20	53,771	

## **APPENDIX 5 – Reserve Schedule**

Fund Description	Balance at 31st March 2019	Movement within Year	Balance at 31st March 2020	Notes
	£'000	£'000	£'000	
Other Earmarked Funds	40			Dente enclose a construction and a close CCC
Deflectograph Consortium	43	(11)		Partnership accounts, not solely CCC
Highways Searches	57	(30)	27	
On Street Parking	2,195	(252)	1,944	
Streetworks Permit scheme	205	(74)	131	
Highways Commutted Sums	862	(2)	860	
Streetlighting - LED replacement	31	8	39	
Community Transport	537	-537	0	
Flood Risk funding	20	0	20	
Real Time Passenger Information (RTPI)	0	216	216	
Waste - Recycle for Cambridge &	101	(407)	4.4	Dente enclose a construction and a close CCC
Peterborough (RECAP)	121	(107)		Partnership accounts, not solely CCC
Travel to Work Steer- Travel Plan+	181	16		Partnership accounts, not solely CCC
	52 0	15	66 83	
Waste and Minerals Local Development Waste reserve	1,637	83	984	
Other earmarked reserves under £30k	(370)	(653)	904 55	
Other earmarked reserves under £30k	(370)	425	55	
Sub total	5,571	(902)	4,669	
Capital Reserves				
Government Grants - Local Transport Plan	0	0	0	Account used for all of P&E
Other Government Grants	1,422	(1,385)	37	
Other Capital Funding	4.647	5.655	10.302	
	, - , -	-,	.,	
Sub total	6,069	4,270	10,339	
TOTAL	11,640	3,368	15,008	

## **APPENDIX 6 – Capital Expenditure and Funding**

### Capital Expenditure

		2019/20			
Total Scheme Revised Budget	Original 2019/20 Budget as per BP	Scheme	Revised Budget for 2019/20	Actual Spend (Yearend)	Actual Variance - (Yearend)
£'000	£'000		£'000	£'000	£'000
		la te consta d'Encor e cont			
075	000	Integrated Transport	075	454	004
375		- Major Scheme Development & Delivery	375	154	-221
889		- Local Infrastructure Improvements	984	899	-85
594		- Safety Schemes	594	266	-328
459		- Strategy and Scheme Development work	467	469	2
3,007		- Delivering the Transport Strategy Aims	3,079	1,166	-1,913
23		- Air Quality Monitoring	23	23	0
16,186	14,591	Operating the Network	16,889	13,884	-3,005
		Highway Services			
83,200		<ul> <li>£90m Highways Maintenance schemes</li> </ul>	6,316	5,398	-918
802		- Pothole grant funding	802	803	1
0		- National Productivity Fund	10	10	0
708	0	- Challenge Fund	588	548	-40
146	-	- Safer Roads Fund	146	97	-49
0	0	- Additional Highways Maintenance	0	-20	-20
		Environment & Commercial Services			
11,064	3,357	- Waste Infrastructure	255	75	-180
680	0	- Northstowe Heritage Centre	560	84	-476
1,000		- Energy Efficiency Fund	365	89	-276
,		Infrastructure & Growth Services			
16,732	475	- Cycling Schemes	3,586	2,219	-1,367
9,116		- Huntingdon - West of Town Centre Link Road	0	_,0	0
49,000		- Ely Crossing	1,469	1,298	-171
149,791		- Guided Busway	500	170	-330
29,982		- King's Dyke	17.300	654	-16.646
1,000		- Scheme Development for Highways Initiatives	688	311	-377
1,000		- A14	350	416	66
22	•	- Other schemes	22	28	6
0	-	Combined Authority Schemes	3,453		-403
11,682		Wisbech Town Centre Access Study	1,182	796	-403
11,002	0	Other Schemes	1,102	790	-300
26.000	0 500		11100	640	40 544
36,290	8,500	- Connecting Cambridgeshire	14,133	619	-13,514
		Capitalisation of Interest	292	265	-27
422,898	55,591		74,428	33,771	-40,657
		Capital Programme variations	-13,505	0	13,505
	43,908	Total including Capital Programme variations	60,923	33,771	-27,152

The increase between the original and revised budget is partly due to the carry forward of funding from 2018/19, this is due to the re-phasing of schemes, which were reported as underspending at the end of the 2018/19 financial year. The phasing of a number of schemes have been reviewed since the published business plan. This still needs to be agreed by General Purposes Committee. (GPC).

An additional grant has been awarded since the published business plan, this being Pothole grant funding.

A new grant has been awarded in 19/20 (£0.680m) via Highways England through the Department for Transports (DfT) Designated Funds Programme providing a contribution to the feasibility, design and delivery of the Northstowe Heritage Facility.

The Capital Programme Board have recommended that services include a variation budget to account for likely slippage in the capital programme, as it is sometimes difficult to allocate this to individual schemes in advance. As forecast underspends start to be reported, these are offset with a forecast outturn for the variation budget, leading to a balanced outturn overall up to the point when slippage exceeds this budget. The allocations for these negative budget adjustments have been calculated and shown against the slippage forecast to date.

## APPENDIX 7 – Commentary on Capital expenditure

Revised Budget	Actual	Actual	Variance		Breakdown of	Variance								
for 2019/20	Spend (March)	Variance (March)	Last Month (February)	Movement	Underspend/ Overspend	Rephasing								
£'000	£'000	£'000	£'000	£'000	£'000	£'000								
Major Sch	eme Developr	nent & Delive	ry											
375	154	154 -221 -134 -87 0												
Originally the became ap forward.	parent that tim		as allocated for 2 ed to extend into			•								
Safety Sch	nemes													
594	266	-328	-321	-7	0	-328								
	spend is mainly Il roll into 2020/		42 scheme whe	re design work	delays has mea	ant the								
Delivering	the Transpor	t Strategy Ain	ns - Highway So	chemes										
1,819	709	-1,110	-938	-172	0	-1,110								
remainder - Car des - Car dela - Ely, 202 - Wir	to be carried or nbridge, Victor ign/consultatio nbridge, Oxford ays - Revised F Broad Street/I 20/21	ut in 2020-21 : ia Avenue/Mai n difficulties ha d Road/Windso Plan upon publ Back Hill - Sch ch Road cycle	ds Causeway – ave delayed deliv or Road – Scher ic consultation c eme rolled into 2 improvments – S	Scheme rolled very on site. ne rolled into 2 omments 2020/21 = £80k	into 2020/21 £1 020/21 £293k - x Construction w	25k - Consultation orks stage in								

Delivering	the Transpor	t Strategy Ain	ns - Cycling Scl	hemes		
1,260	459	-811	-764	-47	-100	-711

Expenditure for a number of cycling schemes, in 2019-20, were less than the amount budgeted:-

• Fenstanton to the Busway

Due to the need to work through a statutory process relating to changing a permissive footpath to a public bridleway by means of a 'Creation Order' this delayed the scheme's delivery.

Detailed design and statutory processes have progressed, but not completed. Construction works at this location are best completed in spring, rather than winter, hence the spend is just £7k in 2019-20, with the remaining funding to be spent in 2020-21.

• Rampton to Willingham

It was originally planned to make some surface improvements to a quiet road that traverses through The Irlams. The condition of the route is such that much more than £100k is required to do this and thus a scheme has not been delivered at this time.

• Girton to Oakington (funded by S106 from Northstowe)

Widening and improving the existing shared use path is likely to involve piping lengths of open ditch and in other areas sheet piling. This requires more complex design and certain approvals to be obtained. This meant a lengthier design phase and hence expenditure in 2019-20 being lower than first anticipated.

• Dry Drayton to NMU (Non-Motorised User) link

Design work has progressed on this scheme, but it will not be delivered until works on the A14 are completed due to its close proximity. The spend for 2019-20 is £35k, with the remaining £145k to be spent in 20/21.

• Papworth to Cambourne

Design work has progressed on this scheme, but it will not be delivered until works on the A14 are complete as the scheme lies on the diversion route that is regularly used by Highways England. Spend for 2019-20 is less than was originally planned.

#### **Operating the Network**

40.000	10.001	-3.005		4 004	0	0.005
16,889	13,884	-3,005	-1,144	-1,861	0	-3,005

Signals

 C233 Cherry Hinton Rd Cambridge (At Queen Ediths Way / Robin Hood junction) £592k underspend in 2019-20.

Work on this scheme has been delayed as a nearby cycle scheme has been pushed back to start January 2020. With the Highways site so close work can only begin after this work is complete. The current plan is to construct from April 2020 onwards.

- C280 Cambridge Mill Rd (At Gwydir St) £44k underspend Site closed down due to Coronavirus work to be completed 2020-21.
- RMS site replacement £52k underspend Less equipment supplied before year end than expected Covid-19 closedown also had some effect.
- Girton Corner £12k underspend Design fees less than expected will be used to complete works in 2020-21.

Carriageway Maintenance

• Bar Hill – scheme slipped into 2020-21 - £170k – starts 6<sup>th</sup> April

<ul> <li>Countywic to complet to 2020-2<sup>2</sup></li> <li>Countywic unavailabl</li> </ul>	e Prep patc e 2019-20 p e Retread p	hing for Surfa programme d programme - te 2019-20 pr	ue to Covid-19 £700k undersp	£300k unders disruption. Fu pend - Workfor	<sup>th</sup> March. pend - Workforc inding will be ca ce hotel accomr isruption. Fundir	rried forward nodation						
<ul> <li>Whittlesfo to be com</li> <li>Martin's B</li> <li>Quayside has preve</li> <li>Design for completed</li> </ul>	<ul> <li>Quayside Walkway, Cambridge - £150k underspend – Legal dispute with Cam Conservancy has prevented work from starting.</li> <li>Design for future year schemes, sites closed down due to coronavirus and work to be completed in 2020-21. Alconbury Weston, new footbridge £165k, Archer Bridge, Barrington £150k, Great Staughton church bridge £50k, B1040 at Hilton £150k.</li> </ul>											
Northstowe Heri	tage Centre	•										
560	84	-476	-415	-61	0	-476						
This scheme was delay: - The creation and - Aligning the des ensuing exemptio - Unavailability of - Detailed design deliverable with th	d signing of g gn and proc ns planning res discovering	grant agreem curement alor source at SCI the that build	nents ngside that of H DC leading the I method origin	Homes Englan e long lead ins	d and processin for pre-app mee	g the etings						
£90m Highways	Maintenanc	ce schemes										
6,316	5,398	-918	-729	-189	0	-918						
There have been schemes not bein approx. to be deli originally schedul moved to Operati	g able to pro vered in 201 ed to be deli	oceed. It was 9/20 to utilise vered under	agreed to brin the underspe the £90m High	g forward 4 ot nd. The new s ways Mainten	her schemes, to schemes which v ance schemes h	talling £823k were nave been						
Energy Efficienc	y Fund											
365	89	-276	-272	-4	0	-276						
A number of sche delayed until it wa scheme.												
Abbey Chesterto												

<b>F</b>													
1,800	353	-1,447	0	-1,447	0	-1,447							
been comple covers Chish been charged	ted. The final o olm Trail Phase d to Chisholm T	utturn for 2019 e One and Abb rail. An apport	0/20 is below th bey-Chestertor tionment exerc	ne forecast. Th n Bridge, and to ise needs to b	alls for the bridg e construction c o date most of th e undertaken, w 2021 financial y	ontract ne costs have ith some							
King's Dyke	1												
17,300	654	-16,646	-16,660	+14	0	-16,646							
Following the E&E Committee decision on 15 <sup>th</sup> August 2019 to re-tender the construction contract for King's Dyke, the profile has been updated to reflect this. The final spend for 2019/20 was £654k. In addition to this, some of the longstop dates will have to be extended within the land agreements and these are likely to be completed during financial year 2020-21. The project is currently out to tender in a two-stage OJEU (Official Journal of the European Union) procurement process.													
Ely Crossing	3												
1,469	1,298	-171	-547	+376	0	-171							
and number of timescales for	of land compen	sation claims and compensation	received in the ation claims is	period was les uncertain as cl	t of £1.469m as ss than expected aims are somet tracted.	d. The							
Combined A	uthority Sche	mes											
3,453	3,050	-403	-73	-330	0	-403							
behind sched	lule due to vari	ous delays in t	he agreements	s between CPC	Authority (CPCA CA & CCC. This prward to 2020/2	has							
Wisbech To	wn Access Stu	ıdy											
1,182	796	-386	-335	-51	0	-386							
been separat	ed out on a uni	ique capital gro longside all the	oup to facilitate e other Combir	e easier trackin ned Authority s	nes. However, th g. For 2019-20 schemes. Work o	the work will							
Huntingdon	West of Town	Centre Link I	Road										
0	3	+3	+3	0	0	+3							

currently und	Expenditure on the scheme now relates to land compensation claims and negotiations which are currently underway. The timescales for resolution of such claims is uncertain. Costs are funded by Community Infrastructure levy contributions (CIL).												
Scheme Development for Highway Iniatives													
688	311	-377	-333	-44	0	-377							
	£1m was originally awarded to fund potential new schemes. This funding will be used over a number of years for this work, so some of the funding has been deferred to future years.												
Investment i	n Connecting	Cambridges	nire										
14,133	619	-13,514	-13,356	-158	0	-13,514							
	ature of the cor curred until 202				back ended and s still £36.29m.	expenditure							

## Capital Funding

	2019/20			
Original 2019/20 Funding Allocation as per BP	Source of Funding	Revised Funding for 2019/20	Actual Spend (Yearend)	Revised Funding Variance - (Yearend)
£'000		£'000	£'000	£'000
17,781	Local Transport Plan	17,781	17,781	0
0	Other DfT Grant funding	2,442	1,840	-602
500	Other Grants	850	1,027	177
4,887	Developer Contributions	4,487	1,755	-2,732
15,158	Prudential Borrowing	23,086	5,511	-17,575
16,973	Other Contributions	25,782	5,857	-19,925
55,299		74,428	33,771	-40,657
-11,683	Capital Programme variations	-13,505	0	13,505
43,616	Total including Capital Programme variations	60,923	33,771	-27,152

The increase between the original and revised budget is partly due to the carry forward of funding from 2018/19, this is due to the re-phasing of schemes, which were reported as underspending at the end of the 2018/19 financial year. The phasing of a number of schemes have been reviewed since the published business plan.

Funding	Amount	Reason for Change
	(£m)	

Revised Phasing (Specific Grant)	0.00	Rephasing of grant funding
Additional Funding (Section 106 & CIL)	-0.58	Additional developer contributions to be used for a number of schemes
Revised Phasing (Other Contributions)	3.16	Revised phasing of King's Dyke spend.
Additional Funding / Revised Phasing (DfT Grant)	2.71	Roll forward and additional Grant funding – Challenge Fund (£0.708m), Safer Roads Fund (£0.146m), Cycle City Ambition Grant (£0.494m), Pothole Action Fund (£0.802m) and Northstowe Heritage Centre (£0.560m).
Additional Funding / Revised Phasing (Prudential borrowing)	6.10	Additional funding required for increased costs for Ely Crossing (£0.469m). Rephasing of Investment in Connecting Cambridgeshire (£5.633m)

# Appendix 8 – Savings Tracker

	Quarter 4				Invest	ment £000		Prior Yea	rs	Planne	d Savings 201	19-20 £000		Prior years		Forecast	Savings 2019	-20 £000						
				800	0 22	8	0	-22	27	0	0	0	0 -63	8 -227	-445	i -28	-27	-28	-528	110				
RAG	Reference	Title	Description	Budgeted Investment Prior Years £000	- Investmen	Investme	Actual nt - Investment 10 19-20 £000		Original Phasing - Q	Original Q1 Phasing - Q2	Original 2 Phasing - Q	Original 3 Phasing - Q •	Original 4 Saving 19-20	Achieved -			Forecast	Current Forecast Phasing - Q4	Forecast	Variance from Plan £000	Saving complete	, % Variance	Direction of travel	Forecast Commentary
Black	B/R.6.103	Shared Service: Historic Environment	Income generation shared services with Peterborough.		0	0	0	ו	0	0	0	0	0 -10	0 0	(	0 0	0	0	0	10	No	100.00	÷	Shared service with PCC, still at discussion stage, saving not made in 2019/20.
Green	B/R.6.105	Transformation of the Infrastructure & Growth Service into a profit centre.	The service recovers its operating costs through recharge and development related income. A large proportion of this is for external clients, such as the Combined Authority & GCP. Commerical operation of the service will maximise income opportunities and standardise the approach to working with external clients.	(	D	0	0		0	0	0	0	0 -7	9 0	-75	) 0	0	0	-79	0	No	0.00	÷	Already taken from base budget
Green	B/R.6.202	Highways Maintenance	Utilising a greater proportion of the on-street parking surplus to fund highways and transport works as allowed by current legislation.	)	D	0	0	)	0	0	0	0	0 -350	0 0	-350	0 0	0	0	-350	0	No	0.00	÷	Change of funding source to accommodate savings
Amber	B/R.6.206	Highways Shared Services Model	Creation of a single, shared highway service across Cambridgeshire and Peterborough.		D	0	0		0	0	0	0	0 -150	0 0	-12	-13	-12	-13	-50	100	No	66.67	÷	The £150k shared service saving will not be achieved until 20/21. However there are savings within Road Safety of £50k which will mitigate this shortfall.
Green	B/R.6.210	Household Recycling Centre changes	Implementation of a permitting system for vans and trailers.		0	0	0		0	0	0	0	0 -60	0 0	-15	-15	-15	-15	-60	0	No	0.00	↔	Saving in 19/20 to be made via vacancy saving within the team.
Green	B/R.6.214	Street Lighting - contract synergies	Annual saving from joint contract drafting with partners. This will not lead to any reduction in street lighting provision.	80	0 22	18	0	-22	27	0	0	0	0 1:	1 -227	11	0	0	0	11	0	No	0.00	÷	Funding adjustment

## Red Amber Green (RAG) rating

**RED** – Not delivered within the target completion date (financial year)

AMBER – Highlighted concerns regarding delivery by completion date

**GREEN** – On target to be delivered by completion date

Update as at 06.04.2020

# **CAMBRIDGE CITY WORKS PROGRAMME**

Local Member & Project Number	Parish/Town	Street	Works	RAG STATUS (Progress measured against 31/03/19 completion date)	Project Update and any Issues or Variance Explan
Carried Forward	rom 2018/19				

Total Local High	way Initiative (LHI) Schemes	27			
	Total Completed	24			
	Total Outstanding	3			
Cllr Linda Jones 30CPX02274	Petersfield	Mill Road	Extend Traffic Regulation Order (TRO) operation	RED	Delayed at request of County Councillor to deliver alongs 19/20 scheme. Expected delivery 06/04/2020.
Cllr Sandra Crawford 30CPX02285	Cherry Hinton	Church End	Physical Traffic Calming	RED	Delayed due to scope changes from original application a investigation of alternative solutions by officers Work due completed end of April 2020 due to lead in times for rubb features.
Cllr Linda Jones 30CPX02296	Petersfield	Great Northern Road	Zebra crossing	RED	Delayed until road adopted and becomes public highway

Local Member & Project Number	Parish/Town	Street	Works	RAG STATUS (Progress measured against 31/03/20 completion date)	Project Update and any Issues or Variance Explan
Current Schemes 19/20					
·	Total LHI Schemes	25			
	Total Completed	21			
	Total Outstanding	4			
Cllr Kavanagh	Romsey	Mill Rd	Extension to existing parking restrictions	RED	Informal consultation delayed due to local elections. Wai revised costs and delivery dates from contractor. Expe delivery 06/04/2020 alongside 18/19 scheme.
Cllr Scutt	Arbury	Carisbrooke Road	Parking restrictions on the corners of Warwick Rd and Histon Rd and along Carisbrooke Rd	GREEN	Works Completed

nation

ngside

on and due to be ubberized

ay.

nation

Vaiting on xpected

Combridge					
Cambridge University Cycling and Walking Subgroup	City Wide	Citywide	Improve cyclist safety	GREEN	Works Completed
Cllr Jones	Arbury	Clarendon Rd	Bollards	GREEN	Works Completed
Cllr Scutt	Arbury	Histon Rd	Mobile Vehicle Activated Sign (MVAS)	GREEN	Works Completed
Cllr Scutt	Castle/Market/Arb ury	Jesus Lock Bridge	Installation of new road markings and improved signage	GREEN	Works Completed
Cllr Meschini	Kings Hedges	Middleton Close/ Milton Rd junction	Parking restrictions, Double Yellow Lines proposed	GREEN	Works Completed
Cllr Whitehead	Abbey	Wadloes Rd	Parking restrictions (extension of Double Yellow Lines past McDonalds)	GREEN	Works Completed
Cllr Jones	Petersfield	George IV St	Parking restrictions, Double Yellow Lines proposed	GREEN	Works Completed
Cllr Taylor	Queen Edith's	Queen Edith's Way	Mobile Vehicle Activated Sign (MVAS)	GREEN	Works Completed
Cllr Kavanagh	Romsey	Cromwell Rd	Parking restrictions	RED	Lining programme delayed due to wet weather. Expected delivery week commencing 06/04/2020.
Cllr Manning	Chesterton	Hurst Park Avenue	Installation of 2no. additional street lights	GREEN	Works Completed
Cllr Jones / Cllr Kavanagh	Romsey/Petersfiel d	Carter Bridge	Lining works on the bridge	GREEN	Works Completed
Cllr Crawford/ various applicants	Cherry Hinton	Walpole Rd/ Cherry Hinton Rd junction	Raised table	RED	Delayed due to length of time for the consultation and subsequent contractor mobilisation. Awaiting target cost.
Cllr Manning	Chesterton	Chesterton Hall Crescent	New street light	GREEN	Works Completed
Cllr Manning	Chesterton	Hurst Park Estate	Parking restrictions in the area, Double Yellow Lines proposed	GREEN	Works Completed
Cllr Manning	Chesterton	Springfield Rd	New street light	GREEN	Works Completed
Cllr Taylor	Queen Edith's	Holbrook Rd	Speed cushions	RED	Delayed due to length of time for the consultation and subsequent contractor mobilisation. Following consultation, residents have indicated a preference for soft traffic calming. Design to be completed by 06/04/20.
Cllr Kavanagh	Romsey	Hobart St	Road markings and signs at Marmora Rd/Hobart Rd junction	GREEN	Works Completed
Cllr Richards	Castle	Garden Walk	New street light	GREEN	Works Completed
Cllr Manning	Chesterton	Hurst Park Estate	Mobile Vehicle Activated Sign (MVAS)	GREEN	Works Completed
Cllr Meschini	Kings Hedges	Basset Cl	New street light	GREEN	Works Completed
Cllr Whitehead	Abbey	Newmarket Road	Improvements to the pedestrian crossing	GREEN	Works Completed
Cllr Taylor	Queen Edith's	Rotherwick Way	Parking restrictions	GREEN	Works Completed
Cllr Taylor	Queen Edith's	Rotherwick Way	New street light	GREEN	Works Completed

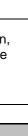
eather. Expected 04/2020.	
onsultation and aiting target cost.	
onsultation and	
wing consultation, soft traffic calming. /04/20.	

# SOUTH CAMBRIDGESHIRE WORKS PROGRAMME


	Total LHI Schemes Total Completed				
	Total Outstanding				
Cllr Hickford 30CPX02360	Newton	Whittlesford Road/Cambridge Road/Fowlmere Road	Speed cushions/lining adjustments	RED	Delayed due to level of consultation undertake combined with similar scheme from 19/20 in the same parish.

Local Member & Project Number	Parish/Town	Street	Works	RAG STATUS (Progress measured against 31/03/20 completion date)	Project Update and any Issues or Variance Explanation
<b>Current Schemes 1</b>	9/20				
	Total LHI Schemes	17			
	Total Completed	13			
	Total Outstanding	4			
Cllr Topping	Thriplow PC	Village Wide	Signage and road marking improvements	GREEN	Works Completed
Cllr Batchelor	Horseheath PC	Horseheath Bypass	Speed limit reduction to 50mph, crossing points improvements, unsuitable for HGVs at Howards Lane	GREEN	Works Completed
Cllr Nieto	Hardwick PC	Village Wide	Mobile Vehicle Activated Sign (MVAS)	GREEN	Works Completed
Cllr Jenkins	Histon and Impington PC	Village Wide	Footpath Improvements	GREEN	Works Completed
Cllr Smith	Swavesey PC	Rose and Crown Road	30mph speed limit extension + 40mph buffer zone + dragon's teeth marking	GREEN	Works Completed
Cllr Wotherspoon	Cottenham PC	Histon Road	Soft traffic calming	GREEN	Works Completed
Cllr Topping	FowImere PC	Village Wide	20mph Speed Limit in village with speed cushions	RED	Delayed due to lead in times for delivery. Will no be delivered until next financial year due to lead i times for rubberized products. Awaiting on revise target cost.
Cllr Topping	Whittlesford PC	Duxford Road	School solar powered flashing signs and various road markings.	GREEN	Works Completed.










Cllr Van Der Ven	Bassingbourn - cum - Kneesworth PC	Guise Lane	Modifications to traffic island and parking restrictions	GREEN	Works Completed
Cllr Hudson	Oakington and Westwick PC	Dry Drayton Road	40mph Speed Limit	GREEN	Works Completed
Cllr Howell	Cambourne PC	Eastgate	Zebra Crossing	RED	Delayed until road adopted and becomes public highway.
Cllr Topping	Pampisford PC	Brewery Road	Central Island	RED	Delayed due to lead in times for delivery. Order raised. Expected to be delivered by end April 202 due to lead in times for rubberized pedestrian island.
Cllr Bradman	Fen Ditton PC	Wright's Close	Parking Restrictions	GREEN	Works Completed
Cllr Batchelor	Linton PC	The Grip	Sign and line improvements plus passive traffic calming. Plus MVAS.	GREEN	Works Completed
Cllr Hickford / Cllr Cuffley	Newton PC	Harston Road	Round top speed table	RED	Delayed due to need to alter traffic management requirements, waiting on costs from contractor.
Cllr Topping	Ickleton PC	Frogge End	Priority Build Out	GREEN	Works Completed
Cllr Smith	Fen Drayton PC	The Rosary	Removal of existing central kerbed feature and new junction layout	GREEN	Works Completed




# HUNTINGDONSHIRE WORKS PROGRAMME

Local Member & Project Number	Parish/Town	Street	Works	RAG STATUS (Progress measured against 31/03/19 completion date)	
Carried Forward	from 2018/19				

	Total LHI Schemes	23*	*includes 1 x A14 community funded schemes		
	Total Completed	22			
	Total Outstanding	1			
Cllr Giles 30CPX02337	St Neots	Nelson Road / Bushmead Road	Junction widening and improvements	RED	Delayed as proposed scheme does not achieve objective. Alternative solution agreed Cllr, Town Council and Balfour Beatty.

	Current 19/20 LHI So	chemes			
	Total LHI Schemes	21			
	Total Completed	7			
	Total Outstanding	14			
Cllr Wisson	Waresley-cum- Tetworth	B1040 Gamlingay Road/ B1040 Manor Farm Road	40mph Buffer Zones	RED	Works due to start on 31/03/2020 but awaiting new programme date.
Cllr Criswell	Earith	Meadow Lane/ Colne Road/ High Street	Mobile Vehicle Activated Sign (MVAS)	GREEN	Works Completed
Cllr Criswell	Pidley	B1040 High Street/ Oldhurst Road	Give Way feature	RED	Delayed due to revised plan for scheme following resident complaints. Safety audit received. Awaiting target cost.
Cllr Wisson	St Neots	Loves Farm	Removal and relocation of Give Way features	RED	Relocation works complete. Awaiting programme date for removal of give way lines.
Cllr Downes	Buckden	B661 Perry Road	40mph Buffer Zone and gates	RED	Works due to start 09/04/2020
Cllr Criswell	Bluntisham	Bluntisham Heath Road, Wood End	Relocate 30mph speed limit, install Give Way feature, install 40mph Buffer Zone	RED	Delay due to slow progress through design approval and audit. Parish Council requested further clarification including site visit.
Cllr Reynolds	Holywell-cum- Needingworth	Mill Way	New Footway	RED	Footway works complete. Awaiting programme date for top soiling works.
Cllr Bates	Hilton	B1040 St Ives Roa/ Potton Road	Mobile Vehicle Activated Sign (MVAS)	GREEN	Works Completed
Cllr Gardener	Hail Weston	High Street	Speed Reduction	RED	Works due to start 14/04/2020
Cllr Gardener	Tilbrook	Station Road	30mph speed limit	RED	Delay due to delegated decision required following police objection.



Cllr Wilson	Godmanchester	B1044 Cambridge Road	Parking Restrictions	GREEN	Works Completed
Cllr McGuire	Yaxley	Broadway	Zebra Crossing	RED	Delayed due to discussions with contractors and applicant relating to possible cost increase. Awaiting target cost.
Cllr Bywater	Folkesworth & Washingley	Village Area	7.5t Weight Limit	RED	Delayed due to Parish discussions with housing association, agreement reached to reduce scope of scheme to facilitate delivery.
Cllr Reynolds	St Ives	Needingworth Road	Pedestrian Crossing	RED	Delayed due to availability of road space. Expected start date late April.
Cllr Gardener	Winwick	B660	30mph speed limit	RED	Delayed due to discussions with Parish. Plans now agreed and sent to police for agreement.
Cllr Wisson	Abbotsley	B1046 High Street/Pyms Garden/ High Green/ Blacksmith Lane/ Pitsdeam Road	20mph Speed Limit	GREEN	Works Completed
Cllr Rogers	Upwood & The Raveleys	Raveley Road	Give Way Feature Great Raveley	RED	Delayed due to need for revised design following road safety audit. Awaiting target cost.
Cllr Bates	Hemingford Abbots	High Street	Parking Restrictions	GREEN	Works Completed
Cllr Bywater	Elton	Village Area	Replace and renovate conservation lighting columns	GREEN	Works Completed
Cllr Rogers	Warboys	B1040 Fenton Road	Give Way Feature and warning signs	RED	Delayed to tie in with resurfacing scheme. Due to start 30/03/2020 awaiting new programme date.
Cllr Rogers	Abbots Ripton	Wennington Village Area	Mobile Vehicle Activated Sign (MVAS)	GREEN	Works Completed

# FENLAND WORKS PROGRAMME

Local Member & Project Number	Parish/Town	Street	Works	RAG STATUS (Progress measured against 31/03/20 completion date)	Project Update and any Issues or Variance Explanation
<b>Current Schemes</b>	2019/20				
	Total LHI Schemes	15			
	Total Completed	9			
	Total Outstanding	6		1	
Cllr French / Cllr Count / Cllr Gowing	March	Various	Mobile Vehicle Activated Sign	GREEN	Works Completed
Cllr Connor	Doddington	Benwick Road	Footway improvements	GREEN	Works Completed
Cllr Connor / Cllr Costello	Pondersbridge	B1040 (Ramsey Road, Herne Road) & Oilmills Road	Traffic calming	RED	Delayed due to length of time to agree design with applicant. Target cost received, now to be agreed with applicant. Notice of Intent being advertised.
Cllr King	Tydd St Giles	Broad Drove East	Speed limit reduction (buffer zone)	GREEN	Works Completed
Cllr King	Newton	Various	Mobile Vehicle Activated Sign	GREEN	Site works complete. Unit at March depot awaiting collection.
Cllr Boden	Whittlesey	Stonald Road	Mobile Vehicle Activated Sign	GREEN	Site works complete. Unit at March depot awaiting collection.
Cllr Hoy	Wisbech	Rectory Gardens	Motorcycle prohibition & signs	RED	Order raised 04/02/2020, awaiting programme date.
Cllr French / Cllr Count	Wisbech St Mary	Station Rd & High Rd	Mobile Vehicle Activated Sign	GREEN	Works Completed
Cllr Gowing	Wimblington	Sixteen Foot Bank	Warning signs & SLOW markings	GREEN	Works Completed
Cllr French / Cllr Count	March	Hundred Road	Footpath extension	RED	Target cost above agreed budget, possibility of scheme delivered under the March Town Transprt Strategy.
Cllr King	Parson Drove	Sealeys Lane	New footway connecting with northern housing	GREEN	Works Completed
Cllr Boden / Cllr Connor	Whittlesey	Various	Double yellow lines at numerous locations throughout the town	GREEN	Works Completed
Cllr King	Leverington	A1101 & Various	Mobile Vehicle Activated Sign	GREEN	Works Completed
Cllr French / Cllr Count	Christchurch	Mobile Vehicle Activated Sign	Speeding throughout the village	GREEN	Site works complete. Unit at March depot awaiting collection.
Cllr King	Gorefield	High Road	40mph Buffer Zone	GREEN	Works Completed



# EAST WORKS PROGRAMME

Local Member & Project Number		Street	Works	RAG STATUS (Progress measured against 31/03/20 completion date)	Project Update and any Issues or Variance Explanation
<b>Current Schemes</b>	2019/20				

	Total LHI Schemes	11			
	Total Completed	6			
	Total Outstanding	5			
Cllr Goldsack	Soham Primary School	Kingfisher Drive	Pedestrian crossing facility - possible zebra crossing	RED	Delayed due to agreeing additional costs with applicant. Order raised 05/03/2020. Awaiting programme date
Cllr Shuter	Cheveley	Ashley Rd / Centre Dr / Duchess Dr	Speed limit reductions with traffic calming	RED	Delayed due to additional scope requested by applicant Traffic Regulation Order advertised 14/02/2020.Awaiting programme date.
Cllr Every	Ely	Cam Drive	School wig-wags	GREEN	Works Completed
Cllr Ambrose Smith	Littleport	Various	Mobile Vehicle Activated Sign*2	GREEN	Works Completed
Cllr Hunt	Wilburton	A1123 & Various	Methyl Methacrylate lining and Mobile Vehicle Activated Sign	GREEN	Works Completed
Cllr Dupre	Coveney	Park Close / School Lane / Gravel End	40mph buffer zone	GREEN	Works Completed
Cllr Shuter	Burrough Green	Brinkley Road (Burrough End)	Bend improvements - signing & lining	GREEN	Works Completed
Cllr Every / Cllr Bailey	Ely	Various	Mobile Vehicle Activated Sign*3	RED	Site visit completed, locations and unit type agreed. Awaiting delivery of units.
Cllr Goldsack	Isleham	Beck Road & Maltings Lane	20mph zone & traffic calming	RED	Delayed due to design change following meeting with applicant and local councillor in November 2019. Works to be postponed to tie in with surface dressing treatment in 2020/21.
Cllr Dupre	Mepal	Witcham Rd & Sutton Rd	Improve speed limit entry visibility - signs & lines	GREEN	Works Completed
Cllr Schumann	Burwell	Various	Mobile Vehicle Activated Sign*2	GREEN	Unit delivered to depot, awaiting delivery / collection by Parish

n g

# Trees

## **COUNTRYWIDE SUMMARY - HIGHWAY SERVICE**

Update as at the 04.03.2020

Total to date Countywide (starting 1 January 2017)

Replaced	2890

	City	South	East	Fenland	Hunts	Total Countywide
Removed 1st January 2017 to 31st March 2019	10	30	8	4	35	87
Planted 1st January 2017 to 31st March 2019	3	1	2682	0	0	2686

This financial year

summary;

Removed 2019/2020	1	14	62	1	16	94
Planted 2019/2020	0	63	102	8	31	204

Comparison to previous month;

Feb-20	Removed	Planted
City	0	0
South	1	0
East	59 **	1
Fenland	0	0
Hunts	9~	0
	69	1


Mar-20	Removed	Planted
City	0	0
South	0	0
East	0	0
Fenland	0	0
Hunts	0	0
	0	0

**Please Note:** This data comprises of only trees removed and replanted by Highways Maintenance and Highways Projects & Road Safety Teams (inc. LHIs) and Infrastructure and Growth. Whilst officers endeavour to replace trees in the same location they are removed, there are exceptions where alternative locations are selected, as per the county council policy. However trees are replanted in the same divisional area that they were removed.

The April 2020 update includes figures for new trees planted as part of the 2018 Ely Bypass Scheme

Feb 2020 \*\* 43 trees were removed in relation to the A1303 Road Safety Scheme in East

Feb 2020 ~ 25 trees countywide came down during the recent storms Ciara and Dennis (16 in East and 9 in Hunts)



## CAMBRIDGE CITY TREE WORKS

Total Removed in Current Month	MAR	0
Total Planted in Current Month	MAR	0

Ward	Cllr name	Location	Number of trees Removed	Reason Removed	Cllr Informed	Number of trees Replaced in Area
	Sandra	Coldhams				
Coleridge	Crawford	Lane	6	Subsidence	Y	
	Jocelynne	Frenchs				
Castle	Scutt	Road	1	Obstruction	Y	
	Claire	Mitchams				
Castle	Richards	Corner	3	Obstruction	Y	
Newnham	Lucy Nethsingham	Skaters Meadow	1	Obstruction	Y	3
			11			3

## SOUTH TREE WORKS

Total Removed in Current Month	MAR	0
Total Planted in Current Month	MAR	0

Parish	Cllr name	Location	Number of trees Removed	Reason Removed	Cllr Informed	Parish informed	Number of trees Replaced in Area
Comberton	Lina Nieto	Kentings	1	Diseased / Dead	Y	Y	1
Cottenham	Tim Wotherspoon	Twentypence Road	2	Natural Disaster	2017-12- 02	2017-12- 02	2
Duxford	Peter Topping	Ickleton Road	1	Diseased / Dead	2017-02- 02	2017-02- 02	1
Sawston	Roger Hickford	Mill Lane	12	Diseased / Dead	2017-12- 02	2017-12- 02	12
Little Shelford	Roger Hickford	Whittlesford Road	1	Obstruction	2018-10- 25	2018-10- 25	1
Longstowe	Mark Howell	High Street	1	Diseased / Dead	2017-10- 10	2017-10- 10	1
Oakington	Peter Hudson	Queensway	3	Diseased / Dead	2018-10- 25	2018-10- 25	3
Sawston	Roger Hickford	Resbury Close	1	Diseased / Dead	2018-10- 25	2018-10- 25	1

	Susan van de			Diseased /	2018-10-	2018-10-	
Bassingbourn	Ven	North End	2	Dead	29	29	2
		Riddy Lane (behind 3 Baldwins		Diseased /	2018-10- 29	2018-10- 29	
Bourn	Mark Howell	Close)	1	Dead			1
Grantchester	Lina Nieto	Barton Road	1	Diseased / Dead	2018-10- 29	2018-10- 29	1
Histon	David Jenkins	Parlour Close	1	Damaged	2017-12- 02	2017-12- 02	1
Girton	Lynda Harford	Thornton Close	1	Diseased / Dead	2018-10- 25	2018-10- 25	1
Grantchester	Lina Nieto	Mill Way	1	Subsidence	2018-10- 29	2018-10- 29	1
Little Wilbraham	John Williams	O/s 89 High Street	1	Obstruction	2018-06- 01	2018-06- 01	1
Waterbeach	Anna Bradnam	Clayhithe Road	1	Diseased / Dead	2019-03- 11	2019-03- 11	1
Bourn	Mark Howell	Riddy Lane (Church St) corner	4	Diseased / Dead	2019-11- 04	2019-11- 04	4
Hardwick	Lina Nieto	St Neots Rd	8	Diseased / Dead	2019-11- 04	2019-11- 04	8
							21
Comberton	Lina Nieto	Swaynes Lane	1	Obstruction	2020-02- 27	2020-02- 27	
			44				64

## EAST TREE WORKS

Total Removed in Current Month	MAR	0
Total Planted in Current Month	MAR	0

Parish	Cllr name	Location	Number of trees Removed	Reason Removed	Cllr Informed	Parish informed	Number of trees Replaced in Area
				Diseased /			
Ely	Anna Bailey	The Gallery	1	Dead	2017-09-01	2017-09-01	1
	David Ambrose	Queens		Diseased /			
Littleport	Smith	Road no.5	1	Dead	2017-03-24	2017-03-24	1
Ely	Anna Bailey	Angel Drove	1	Diseased / Dead	2017-09-01	2017-09-01	1
		Main St, Lt Thetford		Diseased /			
Ely	Bill Hunt	No.16	1	Dead	2018-09-20	2018-08-02	1
Ely	Anna Bailey	St Catherines	1	Diseased / Dead	2018-07-11	2018-07-11	1
Ely	Anna Bailey & Lis Every	Lynn Road 83a/85	1	Natural Disaster	2018-07-11	2018-07-11	1

				Diseased /			
Ely	Anna Bailey	The Gallery	1	Dead	2017-09-01	2017-06-22	1
	Josh			Diseased /			
Burwell	Schumann	Causeway	1	Dead	2018-11-19	2018-11-19	
	Josh			Natural			
Snailwell	Schumann	The Street	1	Disaster	2019-05-11	2019-05-11	
				Diseased /			
Sutton	Lorna Dupre	Bury Lane	1	Dead	2019-09-25	2019-09-25	2
	Mathew			Removed			
Lode	Shuter	Northfields	1	in Error	2020-01-27	2020-01-27	
	Anna Bailey &	Lynn Road		Natural			
Ely	Lis Every	83a/85	1	Disaster	2020-02-10	2020-02-10	1
Stow cum							
Quay / Lode	Mathew			A1303			
/ Swaffham	Shuter / John			Safety			
Bulbeck	Williams	A1303	43	Scheme	2019-11-19	2019-11-19	
	Mathew	Brinkley		Natural			
Dullingham	Shuter	Road	3	Disaster	2020-20-10	2020-20-10	
	Mathew			Natural			
Dullingham	Shuter	Station Road	2	Disaster	2020-20-10	2020-20-10	
	Mathew			Natural			
Cheveley	Shuter	Broad Green	5	Disaster	2020-20-10	2020-20-10	
	Mark			Natural			
Soham	Goldsack	Northfields	1	Disaster	2020-20-10	2020-20-10	
	Josh	Newmarket		Natural			
Snailwell	Schumann	Road	1	Disaster	2020-20-10	2020-20-10	
	Josh			Natural			
Snailwell	Schumann	The Street	1	Disaster	2020-20-10	2020-20-10	
	Josh	Chippenham		Natural			
Chippenham	Schumann	Rd	1	Disaster	2020-20-10	2020-20-10	
	Mathew			Natural			
Cheveley	Shuter	Ditton Green	1	Disaster	2020-20-10	2020-20-10	
			70				10

#### Additional Trees

Parish	Cllr name	Location	Number of trees	Replaced Date	Planted Narrative - Which trees are being replaced (Location)
Witchford	Lorna Dupre	plot of land	70	Phased rollout - On-going	70 Trees agreed to be planted following initiative between the Parish Council and CCC to help reduce the deficit of trees that had been lost countywide.
Witchford	Lorna Dupre	plot of land	26	Phased rollout - On-going	26 further trees agreed to be planted following initiative between the Parish Council and CCC to help reduce the deficit of trees that had been lost countywide.
Ely		Ely Bypass Project	2678	Project completed in 2018	Number of trees planted as part of the Ely Bypass Scheme
			2774		

Total planted per area = 2784

# FENLAND TREE WORKS

Total Removed in Current Month	MAR	0
Total Planted in Current Month	MAR	0

Parish	Cllr name	Location	Number of trees Removed	Reason Removed	Cllr Informed	Parish informed	Number of trees Replaced in Area
		Westmead		Diseased /	2018-02-	2018-02-	
Wisbech	Samantha Hoy	Avenue	1	Dead	20	20	1
March	Janet French	Elliott Road (Avenue Jct with)	1	Diseased / Dead	2018-02- 20	2018-02- 20	1
Wisbech	Simon Tierney	Southwell Rd	1	Natural Disaster	2018-02- 20	2018-02- 20	1
March	Janet French	Elwyndene Road	1	Diseased / Dead	2018-05- 21	2018-10- 23	1
Wisbech	Samantha Hoy	Rochford Walk	1	Diseased / Dead	2019-08- 01	2019-08- 01	1
							3
			5				8

# HUNTINGDON TREE WORKS

Total Removed in Current Month	MAR	0
Total Planted in Current Month	MAR	0

Parish	Clir name	Location	Number of trees Removed	Reason Removed	Cllr Informed	Parish informed	Number of trees Replaced in Area
		Orchard		Diseased /	2018-03-	2018-10-	
Eaton Ford	Derek Giles	Close	2	Dead	27	29	1
	Simon				2018-03-	2018-10-	
Elton	Bywater	Back Lane	1	Subsidence	27	29	1
				Diseased /	2018-03-	2018-10-	
Fenstanton	lan Bates	Harrison Way	1	Dead	27	29	1
	Graham	Cambridge		Diseased /	2018-03-	2018-10-	
Godmanchester	Wilson	Villas	3	Dead	27	29	3
		Longstaff			2018-03-	2018-10-	
Hartford	Mike Shellens	Way	1	Subsidence	27	29	1
Hemingford				Natural	2018-03-	2018-10-	
Grey	lan Bates	The Thorpe	1	Disaster	27	29	1
	Graham	Coldhams		Diseased /	2018-03-	2018-10-	
Huntingdon	Wilson	North	1	Dead	27	29	1

				Dispaced /	2018-03-	2018-10-	
Huntingdon	Mike Shellens	Norfolk Road	2	Diseased / Dead	2018-03-	2018-10-	1
nuntinguon	Graham	NOTOK Koau	2	Diseased /	2018-03-	2018-10-	
Huntingdon	Wilson	Queens Drive	1	Dead	2018-03-	2018-10-	1
Huntinguon	Ryan Fuller &	Queens brive	-	Deau	27		-
	Kevin			Natural	2018-03-	2018-10-	
St Ives	Reynolds	Ramsey Rd	1	Disaster	27	29	1
				Diseased /	2018-03-	2018-10-	
Wyton	lan Bates	Banks End	1	Dead	27	29	1
				Diseased /	2018-03-	2018-10-	
Yaxley	Mac McGuire	Windsor Rd	1	Dead	27	29	1
	Terence				2018-03-	2018-10-	
Warboys	Rogers	Mill Green	2	Subsidence	27	29	2
				Diseased /	2018-03-	2018-10-	
Fenstanton	lan Bates	Little Moor	1	Dead	27	29	1
				Diseased /	2018-03-	2018-10-	
Hartford	Mike Shellens	Arundel Rd	1	Dead	27	29	1
		Horse					
	Tom	Common		Diseased /	2018-03-	2018-10-	
Huntingdon	Sanderson	Lane	1	Dead	27	29	1
<b>C</b> 1			_	Diseased /	2018-03-	2018-10-	
St Ives	Ryan Fuller	Chestnut Rd	2	Dead	27	29	2
St Nosta	Simore Terle	Charge H D I	2	Diseased /	2018-03-	2018-10-	2
St Neots	Simone Taylor	Cromwell Rd	2	Dead	27	29	2
Yaxley	Mac McGuire	London Rd/Broadway	1	Natural Disaster	2018-03- 27	2018-10- 29	1
Талеу		Ru/Broauway	1	Disaster	2018-03-	29 2018-10-	1
Yaxley	Mac McGuire	Windsor Rd	1	Subsidence	2018-05-	2018-10-	1
		Graveley		Diseased /	2018-03-	2018-10-	
Hilton	lan Bates	Way	1	Dead	27	29	1
		Buckden					
		Road O/S		Natural	2018-10-	2018-10-	
Brampton	Peter Downes	Golf Club	1	Disaster	17	17	1
	Graham				2018-10-	2018-10-	
Godmanchester	Wilson	O/S School	1	Obstruction	17	17	1
	Graham	Claytons Way		Diseased /	2018-10-	2018-10-	
Huntingdon	Wilson	O/S no 13	1	Dead	17	17	1
-		Biggin Lane		Natural	2018-10-	2018-10-	
Ramsey	Adela Costello	O/S 29	1	Disaster	17	17	1
		Upwood Rd		Discourt	2010 10	2010 10	
Ramsey Heights	Adela Costello	O/S Clad's Cottage	1	Diseased / Dead	2018-10- 17	2018-10- 17	1
Ramsey neights	Ryan Fuller &	conage	±.	Dedu	1/	1/	<b>-</b>
	Kevin				2018-10-	2018-10-	
St Ives	Reynolds	Ramsey Rd	1	Subsidence	17	17	
Hemingford		High St O/S		Diseased /	2018-10-	2018-10-	
Grey	lan Bates	no 2	1	Dead	17	17	
	Ryan Fuller &						
	Kevin	Michigan			2019-06-	2019-06-	
St Ives	Reynolds	Road	3	Dead	18	18	
	Ryan Fuller &						
St luos	Kevin	Acoria Dead	1	Subsiderer	2019-06-	2019-06-	
St Ives	Reynolds	Acacia Road	1	Subsidence	18	18	
Dlumbicher	Stove Crievell	High St O/S	1	Desd	2019-07-	2019-07-	
Bluntisham	Steve Criswell	no 2	1	Dead	24	24	

				Diseased /	2019-07-	2019-07-	
Bluntisham	Steve Criswell	Sayers Court	1	Dead	24	24	
Hemingford					2020-01-	2020-01-	
Grey	Ian Bates	Green Close	1	Dead	09	09	
				Natural	2020-02-	2020-02-	
Brington	Ian Gardener	High Street	1	Disaster	10	10	
	Terence			Natural	2020-02-	2020-02-	
Great Stukeley	Rogers	Ermine Street	1	Disaster	10	10	
				Natural	2020-02-	2020-02-	
Bury	Adela Costello	Tunkers Lane	1	Disaster	10	10	
	Terence			Natural	2020-02-	2020-02-	
Warboys	Rogers	Ramsey Rd	1	Disaster	10	10	
	Ryan Fuller &						
	Kevin			Natural	2020-02-	2020-02-	
St Ives	Reynolds	Harrison Way	1	Disaster	10	10	
Hemingford				Natural	2020-02-	2020-02-	
Grey	Ian Bates	Marsh Lane	1	Disaster	10	10	
				Natural	2020-02-	2020-02-	
Ramsey	Adela Costello	Wood Lane	1	Disaster	10	10	
				Natural	2020-02-	2020-02-	
Offord Cluny	Peter Downes	New Road	1	Disaster	10	10	
	Graham			Natural	2020-02-	2020-02-	
Godmanchester	Wilson	West Street	1	Disaster	10	10	
			51				31

## Summary of Place & Economy establishment (P&E)

The table below shows:

- Number of FTE employed in P&E
- Total number FTE on the establishment
- The number of "true vacancies" on the establishment. We are now only reporting the vacancies from our establishment, which means there is a single source.

Notes on data:

- This report no longer includes Culture & Community Services, which moved from P&E to Housing, Communities & Youth under Adrian Chapman on 1<sup>st</sup> April 2019.
- We can report that the % of "true vacancies" in P&E is 14.9% of the overall establishment of posts.
- A piece of work has been undertaken recently to clear down any non-genuine vacancies. This will be reflected in next month's figures.
- At the time of drafting this report we have been unable to confirm the Outdoor Centre vacancies with the respective Head of Centres. However, we believe the vacancies reported are correct based on our understanding and recent discussions with the Head of Centres.

February		Sum of FTE employed	Sum of true vacancies	Total FTE on establishment	Percentage of vacancies
Grand Total		354.5	62	416.5	14.9
	Asst Dir - Environment & Commercial Services	0	1	1	0.0
	Energy	7.6	0	7.6	0.0
	Flood Risk Management	11	2	13	15.4
	Historic Environment	9.6	0	9.6	0.0
	County Planning Minerals & Waste	10.8	4	14.8	27.0
	Waste Disposal including PFI	7.1	1	8.1	12.3
Environmental & Commercial Services	Outdoor Education (Includes Grafham Water)	49.5	16	65.5	24.4
Environment & Commercial Services Tota	al de la constante de la const	95.6	24	119.6	20.1
	Asst Dir - Highways	2	0	2	0.0
	Asset Management	12	3	15	20.0
	Highways Maintenance	36.4	2	38.4	5.2
	Highways Other	8	3	11	27.3
Highways	Highways Projects and Road Safety	38.2	5	43.2	11.6
	Park & Ride	16	1	17	5.9
	Parking Enforcement	16	2	18	11.1
	Street Lighting	4	3	7	42.9
	Traffic Management	42.4	3	45.4	6.6
Highways Total		175	22	197	11.2
	Asst Dir -Infrastructure and Growth	2	0	2	0.0
	Growth and Development	14.8	2	16.8	11.9
	Highways Development Management	15	2	17	11.8
	Major Infrastructure Delivery	24.8	9	33.8	26.6
Infrastructure & Growth Total	Transport & Infrastructure Policy & Funding	14.4	2	16.4	12.2
Infrastructure & Growth Total		71	15	86	17.4
	Executive Director incl. Connecting Cambridgeshire	12.9	1	13.9	7.2
Exec Dir	Business Support	0	0	0	0.0
Exec Dir Total		12.9	1	13.9	7.2

## Monthly Tracker of P&E True Vacancies

	Sum of True Vacancies				
	Oct-19	Nov-19	Dec-19	Jan-20	Feb-20
Environment and Commercial Services	19	21.28 1	20.38 🖡	19	24 🕇
Highways	27	22 👢	23 1	20 👢	22 🕇
Infrastructure and Growth	13	13 👄	13 👄	15 1	15 👄
Exec Director	6	6 ↔	1	1 👄	1 👄
Total	65	62.28	57.38	56	62